Grantee: Birmingham, AL

Grant: B-13-MS-01-0001

January 1, 2019 thru March 31, 2019 Performance

Grant Number: B-13-MS-01-0001

Grantee Name: Birmingham, AL **Contract End Date:** 12/15/2015

Obligation Date:

Grant Status: Active

Estimated PI/RL Funds:

Award Date:

Review by HUD: Reviewed and Approved

QPR Contact: No QPR Contact Found

Grant Award Amount: \$17,497,000.00

LOCCS Authorized Amount: \$17,195,852.00

Total Budget: \$17,497,000.00

Disasters:

Declaration Number

No Disasters Found

Narratives

Disaster Damage:

On April 27, 2011, Alabama was hit by 62 tornadoes which took the lives of 248 people, damaged or destroyed 23,000 homes, and ruined hundreds of other structures, including commercial, industrial and governmental structures. At least 2,794 of the damaged/destroyed homes were located within the City of Birmingham, Alabama. Within 48 hours after the storms of April 27, 2011, City Building Inspection staff completed a block-by-block assessment of damages to structures as a result of these storms. This assessment identified 1,859 structures in the City of Birmingham that suffered structural damage. These structures included the above-referenced 2794 dwelling units (some structures included multi-family residences), along with numerous commercial properties. The inspectors also assessed the percentage of damage to each structure and recorded that data by street address. These damage estimates were then compared to Jefferson County Tax Assessor's records. By multiplying each property's percentage of damage to structures in the City of Birmingham of \$44,200,166.75.

Two 'waves' of storms hit Birmingham on April 27th---one in the morning that moved in a west-to-east direction and damaged properties from Five Points West, West End, Smithfield, Northside, East Birmingham, East Lake and Roebuck. The big storm—an F-4 tornado hit Birmingham at about 6 pm on the 27th (see Attachment A). This second storm smashed into the Pratt City Community, and the Hooper City Neighborhood. Over 2200 (83%) of the 2,794 homes damaged in Birmingham were damaged in the Pratt Community!

Recovery Needs:

In response to the needs identified in the Needs Assessment (above), the City's Plan for Disaster Recovery focuses on the North Pratt Neighborhood.

• North Pratt is the poorest neighborhood in the Community which experienced 83% of the damages from the April 2011 disaster

• North Pratt is the neighborhood that received the most damage to housing and infrastructure in combination

• The R/UDAT Plan identified the priority need for the City to re-build community facilities and to re-establish linkages between residents and facilities (including transit) in a walk-able community

North Pratt's housing stock was heavily damaged and extremely underinsured. Many victims remain displaced to this day

• The reconstruction of infrastructure, public facilities and housing anticipated in this plan and future partial plans will 'prime the pump' and foster an environment that sets the table for future re-building

Affirmatively Furthering Fair Housing:

a. Summary of Impediments to fair housing choice.

The Fair Housing Center of Northern Alabama conducted an analysis of impediments to fair housing choice under a contract with the City of Birmingham in order to comply with HUD Regulations 24 CFR. With the input of several city departments, the real estate community, public housing, banking and insurance industry, the Fair Housing Center reports that the following



eight impediments to fair housing exist in Birmingham

1. Lack of equivalent Fair Housing Law in Birmingham

 Potential protected class discrimination in homebuyer lending market
Public policy implementation and lack of Fair Housing training often lead to misunderstanding in local housing initiatives 4. Continuum of care needs to continue to consider the need for permanent housing for the homeless

5. Lack of accessible units for persons with disabilities

6. Need for improved transportation

7. Rental issues for Hispanic, Latino and other protected class housing seekers

8. Declining property values

b. Identify actions taken to overcome effects of impediments identified:

In response to the four new impediments, the Fair Housing Center undertook the following actions in response to the impediments. Impediment #1:Lack of equivalent Fair Housing Law in Birmingham

 1. The Fair Housing Center's Actions:
1. The Fair Housing Center (FHC) and the local HUD area office investigate most of the fair housing complaints filed in the city. The FHC investigates several hundred complaints yearly

2. The FHC has assisted the local HUD office and HUD in Washington DC in working with Alabama legislators to attempt to pass an equivalent fair housing law. To date, those efforts have been unsuccessful. Impediment #2:

Potential protected class discrimination in homebuyer lending market

Fair Housing Center's Actions:

1. The FHC annually reviews HMDA data for local mortgage lenders

2. Training for lenders is provided either by contract or as part of the center's annual fair housing training 3. Conducted training for potential homebuyers

Impediment #3:

Public policy implementation and lack of Fair Housing training often lead to misunderstanding in localt;

FairHng Center's Actions:

1. The FHC continues to make available training to all housing providers and the general public through presentations at community and neighborhood meetings, specific training for providers and printed materials for public distribution. 2. The FHC provides training for city officials and employees. Trainings are provided for city officials each year for the purpose of training new persons. City Council members and/or their staff representatives attend the sessions. Impediment #4:

Continuum of care needs to continue to consider the need for permanent housing for the homeless Fair Housing Center's Actions:

1. The FHC works with agencies that represent persons with HIV/AIDS such as AIDS Alabama Outreach and with groups that work with the homeless and persons at risk of becoming homeless such as JCCEO and others

Additionally, the City of Birmingham, in an effort to comply with HUD regulation 24 CFR 91.52(a), has undertaken several activities to promote fair and equal housing opportunities for its citizens. The City has also continued its efforts to affirmatively further fair housing during PY 2012 as required at 24 CFR 93.52(a). Activities below will address many of the steps taken to provide access to equal housing choices. In the last Analysis of Impediments to Fair Housing Choice study conducted by the Fair Housing Center of Northern Alabama, several impediments were identified that the City continues to address. Below is a brief summary of the activities undertaken to address these impediments in an effort to improve the quality of living for its citizens.During PY 2012, the City undertook the following actions to promote affirmatively furthering fair housing as required under 24CFR 91.52(a) and 24CFR 570.904(c).

• The City continues to support the fair housing ordinance that they adopted on August 26, 1980.

• Through an agreement with the City, the fair housing center continues to provide education and outreach activities to the citizens of this area.

• The City of Birmingham has offered to the community several housing programs that would allow for repair. These programs continue to be effective in assisting low to moderate income families. The 2012 Volunteer Rehab Program works in conjunction with Worldchangers volunteers. Homes for the project are selected by Worldchangers. In addition, the Deferred Loan, Rehabilitation Loan and Critical Repair Grant programs are designed to provide a means for eligible residents to bring their home up to City Housing Code standards.

• The City continues to financially support programs that offer housing counseling and other housing assistance. Agencies such as Neighborhood Housing Services of Birmingham and Rising West Princeton all provide a variety of services. With homelessness being a concern for the community, the City provides funding to organizations that provide assistance to this population.

• Homelessness is another issue that remains a concern. The City continues its commitment to support organizations that provide emergency, transitional, and related services to the City's homeless population. The City has in place its 10-Year Plan to End Chronic Homelessness. Copies are available on line at www.birminghamal.govundertheCommunityDevelopmentDepartment link.

In summary, the City's current efforts demonstrate the magnitude to which it is committed to improve living conditions and employment opportunities for all. Cooperative agreements made with municipalities surrounding the City show that it is necessary for all to work together for the good of the entire area. As a result of the April2011 tornadoes that devastated several Birmingham communities, the City's commitment to affirmatively further fair housing is ever more important in the rebuilding of this city. Working closely with lenders and developers in re-designing communities will be amonumental, but reachable, task to ensure fair and equitable housing opportunities for all.

Overall	This Report Period	To Date
Total Projected Budget from All Sources	\$0.00	\$17,497,000.00
Total Budget	\$0.00	\$17,497,000.00
Total Obligated	\$408,517.36	\$17,497,000.00
Total Funds Drawdown	\$0.00	\$7,682,873.20
Program Funds Drawdown	\$0.00	\$7,682,873.20
Program Income Drawdown	\$0.00	\$0.00



Program Income Received	\$0.00	\$0.00
Total Funds Expended	\$883,590.05	\$9,219,711.93
HUD Identified Most Impacted and Distressed	\$9,219,711.93	\$9,219,711.93
Other Funds	\$ 0.00	\$ 0.00
Match Funds	\$ 0.00	\$ 0.00
Non-Match Funds	\$ 0.00	\$ 0.00
Funds Expended		

Funds Expended

Overall	This Period	To Date
City of Birmingham	\$ 883,590.05	\$ 9,219,711.93

Progress Toward Required Numeric Targets

Requirement	Target	Projected	Actual
Overall Benefit Percentage	50.00%	72.21%	40.69%
Minimum Non Federal Match	\$.00	\$.00	\$.00
Overall Benefit Amount	\$8,095,836.48	\$11,691,672.95	\$6,589,053.78
Limit on Public Services	\$2,624,550.00	\$.00	\$.00
Limit on Admin/Planning	\$3,499,400.00	\$1,305,327.05	\$1,093,819.42
Limit on Admin	\$874,850.00	\$874,850.00	\$663,342.37
Most Impacted and Distressed	\$.00	\$17,497,000.00	\$9,219,711.93

Overall Progress Narrative:

On April 27, 2011, Alabama was hit by 62 tornadoes which took the lives of 248 people, damaged or destroyed 23,000 homes, and ruined hundreds of other structures, including commercial, industrial and governmental structures. At least 2,794 of the damaged/destroyed homes were located within the City of Birmingham, Alabama. Within 48 hours after the storms of April 27, 2011, City Building Inspection staff completed a block-by-block assessment of damages to structures as a result of these storms. This assessment identified 1,859 structures in the City of Birmingham that suffered structural damage. These structures included the above-referenced 2794 dwelling units (some structures included multi-family residences), along with numerous commercial properties. The inspectors also assessed the percentage of damage to each structure and recorded that data by street address. These damage estimates were then compared to Jefferson County Tax Assessor's records. By multiplying each property's percentage of damage by the Tax Assessor's valuation for the structure, it was determined that there was a total dollar amount of physical damage to structures in the City of Birmingham of \$44,200,166.75.

Two 'waves' of storms hit Birmingham on April 27th---one in the morning that moved in a west-to-east direction and damaged properties from Five Points West, West End, Smithfield, Northside, East Birmingham, East Lake and Roebuck. The big storm—an F-4 tornado hit Birmingham at about 6 pm on the 27th (see Attachment A). This second storm smashed into the Pratt City Community, and the Hooper City Neighborhood. Over 2200 (83%) of the 2,794 homes damaged in Birmingham were damaged in the Pratt Community!

Progress Narrative on Percentage of Completion - Pratt Park Projects, the South Hampton Community Safe Room is 100% complete. The One Pratt Park project is 55% complete and the park project is on schedule and on track to be complete by September 17, 2019.

Project Summary

Project #, Project Title	This Report	To Date	
	Program Funds Drawdown	Project Funds Budgeted	Program Funds Drawdown
R1DR2-Admin, R1Adminstration	\$0.00	\$289,640.56	\$289,640.56
R1DR2-Infrastructure, R1Infrastructure	\$0.00	\$0.00	\$0.00
R1DR2-Multi-Family Housing, R1 Multi-Family Housing	\$0.00	\$2,150,000.00	\$2,150,000.00
R1DR2-Planning, R1 Planning	\$0.00	\$250,000.00	\$250,000.00
R1DR2-Street/Rehab, R1Street/Rehab	\$0.00	\$1,775,811.44	\$1,775,811.44
R2DR2-Admin, R2Administration	\$0.00	\$100,000.00	\$100,000.00
R3DR2, Multi-Family Housing	\$0.00	\$1,102,822.33	\$1,102,822.33
R3DR2 (Ext), Multi-Family Housing (Ext)	\$0.00	\$97,177.67	\$0.00
R4DR2-Admin, R4Administration	\$0.00	\$50,000.00	\$50,000.00



R4DR2-Planning, R4Planning	\$0.00	\$150,000.00	\$150,000.00
R4DR2-Public Facilities/Imp, R4Public Facilities/Imp	\$0.00	\$1,480,200.00	\$1,480,200.00
R4DR2-Single-Family Housing Pratt City (Ext), R4DR2-	\$0.00	\$182,400.00	\$0.00
R5DR2-Admin, Administration	\$0.00	\$223,701.81	\$223,701.81
R5DR2-Admin (Ext), Administration (Ext)	\$0.00	\$98,298.19	\$0.00
R5DR2-Infrastructure (Ext), Infrastructure (Ext)	\$0.00	\$105,322.95	\$0.00
R5DR2-Planning, Planning and Management	\$0.00	\$30,477.05	\$30,477.05
R6 DR2-Single-Family Housing (Ext), R6 DR2-Single Family	\$0.00	\$4,500,000.00	\$0.00
R7 DR2-Public Facilities/Imp (Ext), R7 DR2-Public	\$0.00	\$4,610,000.00	\$0.00
R8DR2-Admin (Ext), R8Administration (Ext)	\$0.00	\$113,209.44	\$0.00
R8DR2-Public Facilities/Imp, R8Public Facilities/Imp	\$0.00	\$80,220.01	\$80,220.01
R8DR2-Public Facilities/Imp (Ext), R8DR2-Public	\$0.00	\$107,718.55	\$0.00

Activities

Project # /

R1DR2-Admin / R1Adminstration



Grantee Activity Number: R1DR2 - Admin Activity Title: R1Admin

Activity Type:	Activity Status:
Administration	Under Way
Project Number:	Project Title:
R1DR2-Admin	R1Adminstration
Projected Start Date:	Projected End Date:
11/01/2013	12/30/2017
Benefit Type:	Completed Activity Actual End Date:
N/A	
National Objective:	Responsible Organization:
N/A	City of Birmingham

Overall Total Projected Budget from All Sources	Jan 1 thru Mar 31, 2019 \$0.00	To Date \$289,640.56
Total Budget	\$0.00	\$289,640.56
Total Obligated	\$0.00	\$289,640.56
Total Funds Drawdown	\$0.00	\$289,640.56
Program Funds Drawdown	\$0.00	\$289,640.56
Program Income Drawdown	\$0.00	\$0.00
Program Income Received	\$0.00	\$0.00
Total Funds Expended	\$0.00	\$289,640.56
City of Birmingham	\$0.00	\$289,640.56
Most Impacted and Distressed Expended	\$289,640.56	\$289,640.56

Activity Description:

Funds will only be used to cover the cost of administering the CDBG-Disaster Recovery Grant.

Location Description:

City of Birmingham Department of Community Development 710 20th Street North, Birmingham, AL 35203

Activity Progress Narrative:

Accomplishments Performance Measures





No Beneficiaries Performance Measures found.

Activity Locations

No Activity Locations found.

Other Funding Sources No Other Funding Sources Found

Other Funding Sources Budgeted - Detail

No Other Match Funding Sources Found

Activity Supporting Documents:

None

Project # / R1DR2-Multi-Family Housing / R1 Multi-Family Housing





Grantee Activity Number: R1DR2-Multi-Family Housing Activity Title: R1Multi-Family Housing

Activity Type: Activity Status: Affordable Rental Housing Under Way **Project Number: Project Title:** R1DR2-Multi-Family Housing **R1** Multi-Family Housing **Projected Start Date: Projected End Date:** 09/15/2014 09/10/2019 **Completed Activity Actual End Date: Benefit Type:** Direct (HouseHold) **National Objective: Responsible Organization:** City of Birmingham Low/Mod

Overall	Jan 1 thru Mar 31, 2019	To Date
Total Projected Budget from All Sources	\$0.00	\$2,150,000.00
Total Budget	\$0.00	\$2,150,000.00
Total Obligated	\$0.00	\$2,150,000.00
Total Funds Drawdown	\$0.00	\$2,150,000.00
Program Funds Drawdown	\$0.00	\$2,150,000.00
Program Income Drawdown	\$0.00	\$0.00
Program Income Received	\$0.00	\$0.00
Total Funds Expended	\$0.00	\$2,150,000.00
City of Birmingham	\$0.00	\$2,150,000.00
Most Impacted and Distressed Expended	\$2,150,000.00	\$2,150,000.00

Activity Description:

1430 Pratt Hwy multi-family project.

Location Description:

1430 Pratt Hwy 35214

Activity Progress Narrative:

	This Report Period	Cumulative Actual Total / Expected
	Total	Total
# of Properties	0	1/1





	This Report Period	Cumulative Actual Total / Expected
	Total	Total
# of Housing Units	0	7/14
# of Multifamily Units	0	7/14

		This Report Period		Cu	Cumulative Actual Total / Expected		
	Low	Mod	Total	Low	Mod	Total	Low/Mod%
# of Households	0	0	0	6/0	1/14	7/14	100.00
# Renter	0	0	0	6/0	1/14	7/14	100.00

Activity Locations

No Activity Locations found.

Other Funding Sources

No Other Funding Sources Found

Other Funding Sources Budgeted - Detail

No Other Match Funding Sources Found

Activity Supporting Documents:

None

Project # / R1DR2-Planning / R1 Planning





Grantee Activity Number: R1DR2-Planning Activity Title: R1 Planning

Activity Type:	Activity Status:
Planning	Under Way
Project Number:	Project Title:
R1DR2-Planning	R1 Planning
Projected Start Date:	Projected End Date:
09/15/2014	09/10/2019
Benefit Type:	Completed Activity Actual End Date:
Area(Survey)	
National Objective:	Responsible Organization:
N/A	City of Birmingham

Overall Total Projected Budget from All Sources	Jan 1 thru Mar 31, 2019 \$0.00	To Date \$250,000.00
Total Budget	\$0.00	\$250,000.00
Total Obligated	\$0.00	\$250,000.00
Total Funds Drawdown	\$0.00	\$250,000.00
Program Funds Drawdown	\$0.00	\$250,000.00
Program Income Drawdown	\$0.00	\$0.00
Program Income Received	\$0.00	\$0.00
Total Funds Expended	\$0.00	\$250,000.00
City of Birmingham	\$0.00	\$250,000.00
Most Impacted and Distressed Expended	\$250,000.00	\$250,000.00

Activity Description:

Planning of activities in response to the 2011 disaster.

Location Description:

Census Tract 11.00 and the surrounding affected disaster area.

Activity Progress Narrative:

	This Report Period	Cumulative Actual Total / Expected
	Total	Total
# of Plans or Planning Products	0	4/1



No Beneficiaries Performance Measures found.

Activity Locations

No Activity Locations found.

Other Funding Sources No Other Funding Sources Found

Other Funding Sources Budgeted - Detail

No Other Match Funding Sources Found

Activity Supporting Documents:

None

Project # / R1DR2-Street/Rehab / R1Street/Rehab



Grantee Activity Number: R1DR2-Street/Rehab Activity Title: R1Rehab

Activity Type:	Activity Status:
Construction/reconstruction of streets	Under Way
Project Number:	Project Title:
R1DR2-Street/Rehab	R1Street/Rehab
Projected Start Date:	Projected End Date:
11/01/2013	09/01/2019
Benefit Type:	Completed Activity Actual End Date:
Area (Census)	
National Objective:	Responsible Organization:
Low/Mod	City of Birmingham

Overall	Jan 1 thru Mar 31, 2019	To Date
Total Projected Budget from All Sources	\$0.00	\$1,775,811.44
Total Budget	\$0.00	\$1,775,811.44
Total Obligated	\$0.00	\$1,775,811.44
Total Funds Drawdown	\$0.00	\$1,775,811.44
Program Funds Drawdown	\$0.00	\$1,775,811.44
Program Income Drawdown	\$0.00	\$0.00
Program Income Received	\$0.00	\$0.00
Total Funds Expended	\$0.00	\$1,775,811.44
City of Birmingham	\$0.00	\$1,775,811.44
Most Impacted and Distressed Expended	\$1,775,811.44	\$1,775,811.44

Activity Description:

Roadways and sidewalks that were damaged as a result of the storm surges will be rehabilitated or replace. The storms, along with 12 months of utility cuts, heavy equipment, and fallen power poles have done significant damage to streets in the neighborhood. In addition, the R/UDAT plan identifies Dugan Avenue in the vicinity of the fire station, new elderly housing and the library as a key link to establishing a walk-able community and Transit oriented Development. Accordingly, the City will reconstruct this section of roads connecting to Dugan Avenue for these purposes. The City will also repave and reinforce bridges in the area to provide for disaster resistance.

Location Description:

Street Improvements will occur on Dugan Avenue.

Activity Progress Narrative:

This Report Period	Cumulative Actual Total / Expected
Total	Total



No Beneficiaries Performance Measures found.

Activity Locations

No Activity Locations found.

Other Funding Sources No Other Funding Sources Found

Other Funding Sources Budgeted - Detail

No Other Match Funding Sources Found

Activity Supporting Documents:

None

Project # / R2DR2-Admin / R2Administration





Grantee Activity Number: R2DR2 - Admin Activity Title: R2Admin

Activity	Type:
----------	-------

Administration **Project Number:** R2DR2-Admin **Projected Start Date:** 09/01/2015 **Benefit Type:** N/A **National Objective:** N/A

Activity Status: Under Way Project Title: R2Administration Projected End Date: 09/01/2019 Completed Activity Actual End Date:

Responsible Organization:

City of Birmingham

Overall		To Date
Total Projected Budget from All Sources	\$0.00 \$0.00	\$100,000.00 \$100,000.00
Total Budget Total Obligated	\$0.00 \$0.00	\$100,000.00 \$100,000.00
Total Funds Drawdown	\$0.00	\$100,000.00
Program Funds Drawdown	\$0.00	\$100,000.00
Program Income Drawdown	\$0.00	\$0.00
Program Income Received	\$0.00	\$0.00
Total Funds Expended	\$0.00	\$100,000.00
City of Birmingham	\$0.00	\$100,000.00
Most Impacted and Distressed Expended	\$100,000.00	\$100,000.00

Activity Description:

Administration for the grant.

Location Description:

710 20th Street North Room 1000 Birmingham, Al 35203

Activity Progress Narrative:

Accomplishments Performance Measures





No Beneficiaries Performance Measures found.

Activity Locations

No Activity Locations found.

Other Funding Sources No Other Funding Sources Found

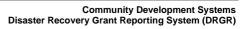
Other Funding Sources Budgeted - Detail

No Other Match Funding Sources Found

Activity Supporting Documents:

None

Project # / R3DR2 / Multi-Family Housing





Grantee Activity Number: R3DR2 Activity Title: Multi-Family Housing

Activity Type:	Activity Status:
Affordable Rental Housing	Under Way
Project Number:	Project Title:
R3DR2	Multi-Family Housing
Projected Start Date:	Projected End Date:
02/03/2016	02/03/2018
Benefit Type:	Completed Activity Actual End Date:
Direct (HouseHold)	
National Objective:	Responsible Organization:
Low/Mod	City of Birmingham

Overall	Jan 1 thru Mar 31, 2019	To Date
Total Projected Budget from All Sources	\$0.00	\$1,102,822.33
Total Budget	\$0.00	\$1,102,822.33
Total Obligated	\$0.00	\$1,102,822.33
Total Funds Drawdown	\$0.00	\$1,102,822.33
Program Funds Drawdown	\$0.00	\$1,102,822.33
Program Income Drawdown	\$0.00	\$0.00
Program Income Received	\$0.00	\$0.00
Total Funds Expended	\$0.00	\$1,102,822.33
City of Birmingham	\$0.00	\$1,102,822.33
Most Impacted and Distressed Expended	\$1,102,822.33	\$1,102,822.33

Activity Description:

To complete site development; to facilitate the closing of a loan from BBVA Compass Bank in the amount of 5.84m which will complete the necessary private financing for the balance of the project; to construct the first 10 units of 84 units to be placed in service on the site.

Location Description:

1430 Pratt Highway, Birmingham, AL 35214

Activity Progress Narrative:

Accomplishments Performance Measures



No Beneficiaries Performance Measures found.

Activity Locations

No Activity Locations found.

Other Funding Sources No Other Funding Sources Found

Other Funding Sources Budgeted - Detail

No Other Match Funding Sources Found

Activity Supporting Documents:

None

Project # / R3DR2 (Ext) / Multi-Family Housing (Ext)





Grantee Activity Number: R3DR2 (Ext) Activity Title: Multi-Family Housing (Ext)

Activity Type:	Activity Status:
Affordable Rental Housing	Under Way
Project Number:	Project Title:
R3DR2 (Ext)	Multi-Family Housing (Ext)
Projected Start Date:	Projected End Date:
03/11/2018	09/30/2022
Benefit Type:	Completed Activity Actual End Date:
Direct (HouseHold)	
National Objective:	Responsible Organization:
Low/Mod	City of Birmingham

Overall	Jan 1 thru Mar 31, 2019	To Date
Total Projected Budget from All Sources	\$0.00	\$97,177.67
Total Budget	\$0.00	\$97,177.67
Total Obligated	\$97,177.67	\$97,177.67
Total Funds Drawdown	\$0.00	\$0.00
Program Funds Drawdown	\$0.00	\$0.00
Program Income Drawdown	\$0.00	\$0.00
Program Income Received	\$0.00	\$0.00
Total Funds Expended	\$0.00	\$0.00
City of Birmingham	\$0.00	\$0.00
Most Impacted and Distressed Expended	\$0.00	\$0.00

Activity Description:

To complete site development; to facilitate the closing of a loan from BBVA Compass Bank in the amount of 5.84m which will complete the necessary private financing for the balance of the project; to construct the first 10 units of 84 units to be placed in service on the site.

Location Description:

1430 Pratt Highway, Birmingham, AL 35214

Activity Progress Narrative:

Accomplishments Performance Measures



No Beneficiaries Performance Measures found.

Activity Locations

No Activity Locations found.

Other Funding Sources No Other Funding Sources Found

Other Funding Sources Budgeted - Detail

No Other Match Funding Sources Found

Activity Supporting Documents:

None

Project # / R4DR2-Admin / R4Administration





Grantee Activity Number: R4DR2-Admin Activity Title: R4Administration

Activity Type:	Activity Status:
Administration	Under Way
Project Number:	Project Title:
R4DR2-Admin	R4Administration
Projected Start Date:	Projected End Date:
03/29/2016	03/29/2018
Benefit Type:	Completed Activity Actual End Date:
N/A	
National Objective:	Responsible Organization:
N/A	City of Birmingham

Overall Total Projected Budget from All Sources	Jan 1 thru Mar 31, 2019 \$0.00	To Date \$50,000.00
Total Budget	\$0.00	\$50,000.00
Total Obligated	\$0.00	\$50,000.00
Total Funds Drawdown	\$0.00	\$50,000.00
Program Funds Drawdown	\$0.00	\$50,000.00
Program Income Drawdown	\$0.00	\$0.00
Program Income Received	\$0.00	\$0.00
Total Funds Expended	\$0.00	\$50,000.00
City of Birmingham	\$0.00	\$50,000.00
Most Impacted and Distressed Expended	\$50,000.00	\$50,000.00

Activity Description:

Administration for the grant.

Location Description:

710 20th Street North Room 1000 Birmingham, Al. 35203

Activity Progress Narrative:

Accomplishments Performance Measures





No Beneficiaries Performance Measures found.

Activity Locations

No Activity Locations found.

Other Funding Sources No Other Funding Sources Found

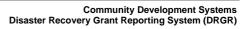
Other Funding Sources Budgeted - Detail

No Other Match Funding Sources Found

Activity Supporting Documents:

None

Project # / R4DR2-Planning / R4Planning





Grantee Activity Number: R4DR2-Planning Activity Title: R4Planning

Activity Type:	Activity Status:
Planning	Under Way
Project Number:	Project Title:
R4DR2-Planning	R4Planning
Projected Start Date:	Projected End Date:
03/29/2016	03/29/2018
Benefit Type:	Completed Activity Actual End Date:
Area(Survey)	
National Objective:	Responsible Organization:
N/A	City of Birmingham
03/29/2016 Benefit Type: Area (Survey) National Objective:	03/29/2018 Completed Activity Actual End Date: Responsible Organization:

Overall Total Projected Budget from All Sources	Jan 1 thru Mar 31, 2019 \$0.00	To Date \$150,000.00
Total Budget	\$0.00	\$150,000.00
Total Obligated	\$0.00	\$150,000.00
Total Funds Drawdown	\$0.00	\$150,000.00
Program Funds Drawdown	\$0.00	\$150,000.00
Program Income Drawdown	\$0.00	\$0.00
Program Income Received	\$0.00	\$0.00
Total Funds Expended	\$0.00	\$150,000.00
City of Birmingham	\$0.00	\$150,000.00
Most Impacted and Distressed Expended	\$150,000.00	\$150,000.00

Activity Description:

Planning of activities in response to the 2011 disaster.

Location Description:

Census Tract 11.00 and the surrounding affected disaster area.

Activity Progress Narrative:

	This Report Period	Cumulative Actual Total / Expected
	Total	Total
# of Plans or Planning Products	0	0/1





No Beneficiaries Performance Measures found.

Activity Locations

No Activity Locations found.

Other Funding Sources No Other Funding Sources Found

Other Funding Sources Budgeted - Detail

No Other Match Funding Sources Found

Activity Supporting Documents:

None

Project # / R4DR2-Public Facilities/Imp / R4Public Facilities/Imp



Grantee Activity Number: R4DR2-Public Facilities/Imp Activity Title: R4Public Facilities/Imp

Activity Type:	Activity Status:
Capacity building for nonprofit or public entities	Under Way
Project Number:	Project Title:
R4DR2-Public Facilities/Imp	R4Public Facilities/Imp
Projected Start Date:	Projected End Date:
03/29/2016	03/29/2018
Benefit Type:	Completed Activity Actual End Date:
Area(Census)	
National Objective:	Responsible Organization:
Low/Mod	City of Birmingham

Overall	Jan 1 thru Mar 31, 2019	To Date
Total Projected Budget from All Sources	\$0.00	\$1,480,200.00
Total Budget	\$0.00	\$1,480,200.00
Total Obligated	\$0.00	\$1,480,200.00
Total Funds Drawdown	\$0.00	\$1,480,200.00
Program Funds Drawdown	\$0.00	\$1,480,200.00
Program Income Drawdown	\$0.00	\$0.00
Program Income Received	\$0.00	\$0.00
Total Funds Expended	\$0.00	\$1,480,200.00
City of Birmingham	\$0.00	\$1,480,200.00
Most Impacted and Distressed Expended	\$1,480,200.00	\$1,480,200.00

Activity Description:

The City of Birmingham proposes to use the funds allocated to this activity toward the property acquisition, design, project delivery and development of two Public Facilities in the CDBG-Disaster Recovery Area (Attachment-A). The Public Facilities are projected to be a Civic Building and a park located between the existing library, 509 Dugan Ave., Birmingham, Al. 35214, and the proposed Civic Building.

The City of Birmingham also proposes to allocate \$400,000.00 for the purpose of the construction of two storm shelters.

Location Description:

The proposed location for the facilities is in the Pratt City community near the Birmingham Public Library, Pratt City Branch, 509 Dugan Ave., Birmingham, Al. 35214, which is in the Presidentially-declared disaster area of Birmingham, Al. The two storm shelters are inside Smithfield Estates Park, 1707-B Huntingdon Drive, Birmingham, Al. 35214, and inside Pratt City Park, 1331 3rd Street, Pratt City, Al. 35214. Both parks are located in neighborhoods that were severly damaged by the 2011 storms and are located in the Presidentially-declared disaster area of Birmingham, Al.

Activity Progress Narrative:



Accomplishments Performance Measures

No Accomplishments Performance Measures

Beneficiaries Performance Measures

No Beneficiaries Performance Measures found.

Activity Locations

No Activity Locations found.

Other Funding Sources No Other Funding Sources Found

Other Funding Sources Budgeted - Detail

No Other Match Funding Sources Found

Activity Supporting Documents:

None

Project # / R4DR2-Single-Family Housing Pratt City (Ext) / R4DR2-





Grantee Activity Number: R4DR2-Single-Family Housing Pratt City Activity Title: R4Single-Family Housing

Activity Type:	Activity Status:
Construction of new housing	Under Way
Project Number:	Project Title:
R4DR2-Single-Family Housing Pratt City (Ext)	R4DR2-Single Family Housing (Ext)
Projected Start Date:	Projected End Date:
03/29/2016	09/30/2022
Benefit Type:	Completed Activity Actual End Date:
Direct (HouseHold)	
National Objective:	Responsible Organization:
Low/Mod	City of Birmingham

Overall	Jan 1 thru Mar 31, 2019	To Date
Total Projected Budget from All Sources	\$0.00	\$182,400.00
Total Budget	\$0.00	\$182,400.00
Total Obligated	\$0.00	\$182,400.00
Total Funds Drawdown	\$0.00	\$0.00
Program Funds Drawdown	\$0.00	\$0.00
Program Income Drawdown	\$0.00	\$0.00
Program Income Received	\$0.00	\$0.00
Total Funds Expended	\$0.00	\$0.00
City of Birmingham	\$0.00	\$0.00
Most Impacted and Distressed Expended	\$0.00	\$0.00

Activity Description:

Construction of Housing. The City of Birmingham proposes to use the funds allocated to this activity toward the acquisition of property and pre-development planning and design for the purpose of constructing new housing in the CDBG-Disaster Recovery Area (Attachment A).

Location Description:

The proposed location for the facilities is in the Pratt City community near the Birmingham Public Library, Pratt City Branch, 509 Dugan Ave., Birmingham, Al. 35214, which is in the Presidentially-declared disaster area of Birmingham, Al.

Activity Progress Narrative:

Accomplishments Performance Measures



No Beneficiaries Performance Measures found.

Activity Locations

No Activity Locations found.

Other Funding Sources No Other Funding Sources Found

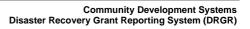
Other Funding Sources Budgeted - Detail

No Other Match Funding Sources Found

Activity Supporting Documents:

None

Project # / R5DR2-Admin / Administration





Grantee Activity Number: R5DR2-Admin Activity Title: R5Administration

Activity Type:	Activity Status:
Administration	Under Way
Project Number:	Project Title:
R5DR2-Admin	Administration
Projected Start Date:	Projected End Date:
05/01/2016	05/01/2018
Benefit Type:	Completed Activity Actual End Date:
N/A	
National Objective:	Responsible Organization:
N/A	City of Birmingham

Overall Total Projected Budget from All Sources	Jan 1 thru Mar 31, 2019 \$0.00	To Date \$223,701.81
Total Budget	\$0.00	\$223,701.81
Total Obligated	\$0.00	\$223,701.81
Total Funds Drawdown	\$0.00	\$223,701.81
Program Funds Drawdown	\$0.00	\$223,701.81
Program Income Drawdown	\$0.00	\$0.00
Program Income Received	\$0.00	\$0.00
Total Funds Expended	\$0.00	\$223,701.81
City of Birmingham	\$0.00	\$223,701.81
Most Impacted and Distressed Expended	\$223,701.81	\$223,701.81

Activity Description:

Location Description:

Activity Progress Narrative:

Accomplishments Performance Measures



No Beneficiaries Performance Measures found.

Activity Locations

No Activity Locations found.

Other Funding Sources No Other Funding Sources Found


Other Funding Sources Budgeted - Detail

No Other Match Funding Sources Found

Activity Supporting Documents:

None

Project # / R5DR2-Admin (Ext) / Administration (Ext)





Grantee Activity Number: R5DR2-Admin (Ext) Activity Title: Administration

Activity Type:
Administration
Project Number:
R5DR2-Admin (Ext)
Projected Start Date:
03/11/2018
Benefit Type:
N/A
National Objective:

N/A

Activity Status: Under Way Project Title: Administration (Ext) Projected End Date: 09/30/2022 Completed Activity Actual End Date:

Responsible Organization:

City of Birmingham

Overall	Jan 1 thru Mar 31, 2019	To Date
Total Projected Budget from All Sources	\$0.00	\$98,298.19
Total Budget	\$0.00	\$98,298.19
Total Obligated	\$98,298.19	\$98,298.19
Total Funds Drawdown	\$0.00	\$0.00
Program Funds Drawdown	\$0.00	\$0.00
Program Income Drawdown	\$0.00	\$0.00
Program Income Received	\$0.00	\$0.00
Total Funds Expended	\$3,413.73	\$98,298.19
City of Birmingham	\$3,413.73	\$98,298.19
Most Impacted and Distressed Expended	\$98,298.19	\$98,298.19

Activity Description:

Location Description:

Activity Progress Narrative:

Accomplishments Performance Measures



No Beneficiaries Performance Measures found.

Activity Locations

No Activity Locations found.

Other Funding Sources No Other Funding Sources Found

Other Funding Sources Budgeted - Detail

No Other Match Funding Sources Found

Activity Supporting Documents:

None

Project # / R5DR2-Infrastructure (Ext) / Infrastructure (Ext)





Grantee Activity Number: R5DR2-Infrastructure (Ext) Activity Title: R5-Infrastructure (Ext)

Activity Type: Acquisition, construction, reconstruction of public facilities Project Number: R5DR2-Infrastructure (Ext) Projected Start Date: 03/11/2018 Benefit Type: Area (Census) National Objective: Low/Mod

Activity Status: Under Way Project Title: Infrastructure (Ext) Projected End Date: 09/30/2022 Completed Activity Actual End Date:

Responsible Organization:

City of Birmingham

Overall	,	To Date
Total Projected Budget from All Sources	\$0.00	\$105,322.95
Total Budget	\$0.00	\$105,322.95
Total Obligated	\$105,322.95	\$105,322.95
Total Funds Drawdown	\$0.00	\$0.00
Program Funds Drawdown	\$0.00	\$0.00
Program Income Drawdown	\$0.00	\$0.00
Program Income Received	\$0.00	\$0.00
Total Funds Expended	\$11,449.40	\$28,575.69
City of Birmingham	\$11,449.40	\$28,575.69
Most Impacted and Distressed Expended	\$28,575.69	\$28,575.69

Activity Description:

Location Description:

Activity Progress Narrative:

Accomplishments Performance Measures



No Beneficiaries Performance Measures found.

Activity Locations

No Activity Locations found.

Other Funding Sources No Other Funding Sources Found


Other Funding Sources Budgeted - Detail

No Other Match Funding Sources Found

Activity Supporting Documents:

None

Project # / R5DR2-Planning / Planning and Management





Grantee Activity Number: R5DR2-Planning Activity Title: R5-Planning

Activity Type:	Activity Status:
Planning	Under Way
Project Number:	Project Title:
R5DR2-Planning	Planning and Management
Projected Start Date:	Projected End Date:
05/01/2016	05/01/2018
Benefit Type:	Completed Activity Actual End Date:
Area (Census)	
National Objective:	Responsible Organization:
N/A	City of Birmingham

Overall	Jan 1 thru Mar 31, 2019	To Date
Total Projected Budget from All Sources	\$0.00	\$30,477.05
Total Budget	\$0.00	\$30,477.05
Total Obligated	\$0.00	\$30,477.05
Total Funds Drawdown	\$0.00	\$30,477.05
Program Funds Drawdown	\$0.00	\$30,477.05
Program Income Drawdown	\$0.00	\$0.00
Program Income Received	\$0.00	\$0.00
Total Funds Expended	\$0.00	\$30,477.05
City of Birmingham	\$0.00	\$30,477.05
Most Impacted and Distressed Expended	\$30,477.05	\$30,477.05

Activity Description:

Location Description:

Activity Progress Narrative:

	This Report Period	Cumulative Actual Total / Expected	
	Total	Total	
# of Plans or Planning Products	0	0/1	



No Beneficiaries Performance Measures found.

Activity Locations

No Activity Locations found.

Other Funding Sources No Other Funding Sources Found

Other Funding Sources Budgeted - Detail

No Other Match Funding Sources Found

Activity Supporting Documents:

None

Project # / R6 DR2-Single-Family Housing (Ext) / R6 DR2-Single Family



Grantee Activity Number: R6DR2 Activity Title: R6DR2 - Single-Family Housing

Activity Type:	Activity Status:
Construction of new housing	Under Way
Project Number:	Project Title:
R6 DR2-Single-Family Housing (Ext)	R6 DR2-Single Family Housing (Ext)
Projected Start Date:	Projected End Date:
03/01/2017	09/30/2022
Benefit Type:	Completed Activity Actual End Date:
Direct (HouseHold)	
National Objective:	Responsible Organization:
Urgent Need	City of Birmingham

Overall	Jan 1 thru Mar 31, 2019	To Date
Total Projected Budget from All Sources	\$0.00	\$4,500,000.00
Total Budget	\$0.00	\$4,500,000.00
Total Obligated	\$0.00	\$4,500,000.00
Total Funds Drawdown	\$0.00	\$0.00
Program Funds Drawdown	\$0.00	\$0.00
Program Income Drawdown	\$0.00	\$0.00
Program Income Received	\$0.00	\$0.00
Total Funds Expended	\$0.00	\$0.00
City of Birmingham	\$0.00	\$0.00
Most Impacted and Distressed Expended	\$0.00	\$0.00

Activity Description:

Construction of Housing. The City of Birmingham proposes to use the funds allocated to this activity toward the development of new housing in the CDBG-Disaster Recovery Area (Attachment A). **Location Description:**

Activity Progress Narrative:

Accomplishments Performance Measures



No Beneficiaries Performance Measures found.

Activity Locations

No Activity Locations found.

Other Funding Sources No Other Funding Sources Found


Other Funding Sources Budgeted - Detail

No Other Match Funding Sources Found

Activity Supporting Documents:

None

Project # / R7 DR2-Public Facilities/Imp (Ext) / R7 DR2-Public





Grantee Activity Number: R7DR2 Activity Title: Public Facilities/Imp

Activity Type:	Activity Status:
Acquisition, construction, reconstruction of public facilities	Under Way
Project Number:	Project Title:
R7 DR2-Public Facilities/Imp (Ext)	R7 DR2-Public Facilities/Imp (Ext)
Projected Start Date:	Projected End Date:
04/01/2017	09/30/2022
Benefit Type:	Completed Activity Actual End Date:
N/A	
National Objective:	Responsible Organization:
Low/Mod	City of Birmingham

Overall	Jan 1 thru Mar 31, 2019	To Date
Total Projected Budget from All Sources	\$0.00	\$4,610,000.00
Total Budget	\$0.00	\$4,610,000.00
Total Obligated	\$0.00	\$4,610,000.00
Total Funds Drawdown	\$0.00	\$0.00
Program Funds Drawdown	\$0.00	\$0.00
Program Income Drawdown	\$0.00	\$0.00
Program Income Received	\$0.00	\$0.00
Total Funds Expended	\$860,364.21	\$1,270,020.17
City of Birmingham	\$860,364.21	\$1,270,020.17
Most Impacted and Distressed Expended	\$1,270,020.17	\$1,270,020.17

Activity Description:

The City of Birmingham proposes to use the funds allocated to this activity toward the project delivery and development of two Public Facilities in the CDBG-Disaster Recovery Area. The Public Facilities are projected to be a Civic Building and a park located between the existing library, 509 Dugan Ave, Birmingham, AL 35214, and the proposed Civic Building. The City began property acquisition and schematic design of this project during 2016 and is programming funding to use for construction and further development.

The City of Birmingham also proposes to allocate \$750,000 for the purpose of the construction of a storm shelter.

Location Description:

The proposed location for the facilities is in the Pratt City community near the Birmingham Public Library, Pratt City Branch, 509 Dugan Ave., Birmingham, Al. 35214, which is in the Presidentially-declared disaster area of Birmingham, Al. The proposed location for the storm shelter is at South Hampton Elementary School, 565 Sheridan Road, Birmingham, AL, 35214, located in a neighborhood that was severely damaged by the 2011 storms and is located in the Presidentially-declared disaster area of Birmingham, AL.

Activity Progress Narrative:



Accomplishments Performance Measures

	This Report Period	Cumulative Actual Total / Expected	
	Total	Total	
# of Non-business	0	0/1	

Beneficiaries Performance Measures

No Beneficiaries Performance Measures found.

Activity Locations

No Activity Locations found.

Other Funding Sources

No Other Funding Sources Found

Other Funding Sources Budgeted - Detail

No Other Match Funding Sources Found

Activity Supporting Documents:

None

Project # / R8DR2-Admin / R8Administration



Grantee Activity Number: R8DR2-Admin (Ext) Activity Title: R8Administration (Ext)

Activity Type:	Activity Status:
Administration	Under Way
Project Number:	Project Title:
R8DR2-Admin	R8Administration
Projected Start Date:	Projected End Date:
09/01/2017	09/30/2022
Benefit Type:	Completed Activity Actual End Date:
N/A	
National Objective:	Responsible Organization:
N/A	City of Birmingham

Overall Total Projected Budget from All Sources	Jan 1 thru Mar 31, 2019 \$0.00	To Date \$113,209.44
Total Budget	\$0.00	\$113,209.44
Total Obligated	\$0.00	\$113,209.44
Total Funds Drawdown	\$0.00	\$0.00
Program Funds Drawdown	\$0.00	\$0.00
Program Income Drawdown	\$0.00	\$0.00
Program Income Received	\$0.00	\$0.00
Total Funds Expended	\$8,362.71	\$32,226.13
City of Birmingham	\$8,362.71	\$32,226.13
Most Impacted and Distressed Expended	\$32,226.13	\$32,226.13

Activity Description:

Location Description:

Activity Progress Narrative:

Accomplishments Performance Measures



No Beneficiaries Performance Measures found.

Activity Locations

No Activity Locations found.

Other Funding Sources No Other Funding Sources Found


Other Funding Sources Budgeted - Detail

No Other Match Funding Sources Found

Activity Supporting Documents:

None

Project # / R8DR2-Public Facilities/Imp / R8Public Facilities/Imp





Grantee Activity Number: R8DR2-Public Facilities/Imp Activity Title: R8Public Facilities/Imp

Activity Type:	Activity Status:	
Acquisition, construction, reconstruction of public facilities	Under Way	
Project Number:	Project Title:	
R8DR2-Public Facilities/Imp	R8Public Facilities/Imp	
Projected Start Date:	Projected End Date:	
09/01/2017	09/01/2019	
Benefit Type:	Completed Activity Actual End Date:	
N/A		
National Objective:	Responsible Organization:	
Low/Mod	City of Birmingham	

Overall	Jan 1 thru Mar 31, 2019	To Date
Total Projected Budget from All Sources	\$0.00	\$80,220.01
Total Budget	\$0.00	\$80,220.01
Total Obligated	\$0.00	\$80,220.01
Total Funds Drawdown	\$0.00	\$80,220.01
Program Funds Drawdown	\$0.00	\$80,220.01
Program Income Drawdown	\$0.00	\$0.00
Program Income Received	\$0.00	\$0.00
Total Funds Expended	\$0.00	\$80,220.01
City of Birmingham	\$0.00	\$80,220.01
Most Impacted and Distressed Expended	\$80,220.01	\$80,220.01

Activity Description:

The City of Birmingham proposes to use the funds allocated to this activity toward the project delivery and development of two Public Facilities in the CDBG-Disaster Recovery Area. The Public Facilities are projected to be a Civic Building and a park located between the existing library, 509 Dugan Ave., Birmingham, Al 35214, and the proposed Civic Building. The City began property acquisition and schematic design of this project during 2016 and is programming funding to use for construction and further development.

Location Description:

The proposed location for the facilities is in the Pratt City community near the Birmingham Public Library, Pratt City Branch, 509 Dugan Ave., Birmingham, Al. 35214, which is in the Presidentially-declared disaster area of Birmingham, Al.

Activity Progress Narrative:



Accomplishments Performance Measures No Accomplishments Performance Measures

Beneficiaries Performance Measures No Beneficiaries Performance Measures found.

Activity Locations

No Activity Locations found.

Other Funding Sources No Other Funding Sources Found

Other Funding Sources Budgeted - Detail

No Other Match Funding Sources Found

Activity Supporting Documents:

None

Project # / R8DR2-Public Facilities/Imp (Ext) / R8DR2-Public





Grantee Activity Number: R8DR2 Public Facilities/Imp (Ext) Activity Title: R8Public Facilities/Imp (Ext)

Activity Type:	Activity Status:
Acquisition, construction, reconstruction of public facilities	Under Way
Project Number:	Project Title:
R8DR2-Public Facilities/Imp (Ext)	R8DR2-Public Facilities/Imp (Ext)
Projected Start Date:	Projected End Date:
03/11/2018	09/30/2022
Benefit Type:	Completed Activity Actual End Date:
N/A	
National Objective:	Responsible Organization:
Low/Mod	City of Birmingham

Overall	Jan 1 thru Mar 31, 2019	To Date
Total Projected Budget from All Sources	\$0.00	\$107,718.55
Total Budget	\$0.00	\$107,718.55
Total Obligated	\$107,718.55	\$107,718.55
Total Funds Drawdown	\$0.00	\$0.00
Program Funds Drawdown	\$0.00	\$0.00
Program Income Drawdown	\$0.00	\$0.00
Program Income Received	\$0.00	\$0.00
Total Funds Expended	\$0.00	\$107,718.55
City of Birmingham	\$0.00	\$107,718.55
Most Impacted and Distressed Expended	\$107,718.55	\$107,718.55

Activity Description:

The City of Birmingham proposes to use the funds allocated to this activity toward the project delivery and development of two Public Facilities in the CDBG-Disaster Recovery Area. The Public Facilities are projected to be a Civic Building and a park located between the existing library, 509 Dugan Ave., Birmingham, Al 35214, and the proposed Civic Building. The City began property acquisition and schematic design of this project during 2016 and is programming funding to use for construction and further development.

Location Description:

The proposed location for the facilities is in the Pratt City community near the Birmingham Public Library, Pratt City Branch, 509 Dugan Ave., Birmingham, Al. 35214, which is in the Presidentially-declared disaster area of Birmingham, Al.

Activity Progress Narrative:

Accomplishments Performance Measures

This Report Period Total Cumulative Actual Total / Expected Total





No Beneficiaries Performance Measures found.

Activity Locations

No Activity Locations found.

Other Funding Sources No Other Funding Sources Found

Other Funding Sources Budgeted - Detail

No Other Match Funding Sources Found

Activity Supporting Documents:

None



